

3rd **International Conference on Road and Rail Infrastructure** 28–30 April 2014, Split, Croatia

Road and Rail Infrastructure III

STATISTICS OF ST

Stjepan Lakušić – EDITOR

mmmm

Organizer University of Zagreb Faculty of Civil Engineering Department of Transportation

mmmmm



CETRA²⁰¹⁴ 3rd International Conference on Road and Rail Infrastructure 28–30 April 2014, Split, Croatia

TITLE Road and Rail Infrastructure III, Proceedings of the Conference CETRA 2014

еDITED BY Stjepan Lakušić

ISSN 1848-9850

PUBLISHED BY Department of Transportation Faculty of Civil Engineering University of Zagreb Kačićeva 26, 10000 Zagreb, Croatia

DESIGN, LAYOUT & COVER PAGE minimum d.o.o. Marko Uremović · Matej Korlaet

PRINTED IN ZAGREB, CROATIA BY "Tiskara Zelina", April 2014

COPIES 400

Zagreb, April 2014.

Although all care was taken to ensure the integrity and quality of the publication and the information herein, no responsibility is assumed by the publisher, the editor and authors for any damages to property or persons as a result of operation or use of this publication or use the information's, instructions or ideas contained in the material herein.

The papers published in the Proceedings express the opinion of the authors, who also are responsible for their content. Reproduction or transmission of full papers is allowed only with written permission of the Publisher. Short parts may be reproduced only with proper quotation of the source.

Proceedings of the 3rd International Conference on Road and Rail Infrastructures – CETRA 2014 28–30 April 2014, Split, Croatia

Road and Rail Infrastructure III

EDITOR Stjepan Lakušić Department of Transportation Faculty of Civil Engineering University of Zagreb Zagreb, Croatia **CFTRA**²⁰¹⁴ 3rd International Conference on Road and Rail Infrastructure 28-30 April 2014, Split, Croatia

ORGANISATION

CHAIRMEN

Prof. Stiepan Lakušić, University of Zagreb, Faculty of Civil Engineering Prof. Željko Korlaet, University of Zagreb, Faculty of Civil Engineering

ORGANIZING COMMITTEE


Prof. Stiepan Lakušić Prof. Želiko Korlaet Prof. Vesna Dragčević Prof. Tatiana Rukavina Assist, Prof. Ivica Stančerić dr. Maia Ahac Ivo Haladin dr. Saša Ahac losipa Domitrović Tamara Džambas

All members of CETRA 2014 Conference Organizing Committee are professors and assistants of the Department of Transportation, Faculty of Civil Engineering at University of Zagreb.

INTERNATIONAL ACADEMIC SCIENTIFIC COMMITTEE

Prof. Vesna Dragčević, University of Zagreb Prof. Isfendiyar Egeli, Izmir Institute of Technology Prof. Rudolf Eger, RheinMain University Prof. Ešref Gačanin, Univeristy of Sarajevo Prof. Nenad Gucunski, Rutgers University Prof. Libor Izvolt. University of Zilina Prof. Lajos Kisgyörgy, Budapest University of Technology and Economics Prof. Željko Korlaet, University of Zagreb Prof. Zoran Krakutovski, University of Skopie Prof. Stjepan Lakušić, University of Zagreb Prof. Dirk Lauwers. Ghent University Prof. Zili Li, Delft University of Technology Prof. Janusz Madejski, Silesian University of Technology Prof. Goran Mladenović, University of Belgrade Prof. Otto Plašek, Brno University of Technology Prof. Vassilios A. Profillidis, Democritus University of Thrace Prof. Carmen Racanel, Technical University of Civil Engineering Bucharest Prof. Tatiana Rukavina, University of Zagreb Prof. Andreas Schoebel, Vienna University of Technology Prof. Mirjana Tomičić-Torlaković, University of Belgrade Prof. Audrius Vaitkus, Vilnius Gediminas Technical University Prof. Nencho Nenov, University of Transport in Sofia

Prof. Marijan Žura, University of Ljubljana



OFFTRACKING CONTROL REQUIREMENTS FOR QUALITY ROUNDABOUT DESIGN

Ivica Stančerić¹, Tomislav Dobrica², Saša Ahac¹, Vesna Dragčević¹, Danijel Tenžera² 1 University of Zagreb, Faculty of Civil Engineering, Croatia

2 Hrvatske ceste d.o.o., Zagreb, Croatia

Abstract

In the last 10 years in Croatia numerous roundabouts have been built in urban and interurban areas. As a rule, these roundabouts replaced the existing three-leg and four-leg intersection in order to increase intersection safety and capacity. Replacement of four and three-leg intersections with roundabouts was often carried out without taking into account the ranking of intersecting roads and spatial requirements. Because of that the capacity and safety levels on these roundabouts were often lower than those on previous four or three-leg intersections. In some cases, poor roundabout design resulted in insufficient lane width on entrance and exit (offtracking control problem). These problems are particularly pronounced when the road axis do not intersect at right angle. Unfortunately, lessons learned from these bad examples weren't adopted, and designers are continuing with poorly designed roundabouts. The main reason for this stems from the fact that there are no official guidelines or regulations for the roundabout design in Croatia. Designers are trying to cope with this situation in different ways; often they are partially studying foreign guidelines and seeking for the solution that fits their problem. In this paper key elements for successful roundabout design will be shown, based on the example of recently constructed roundabout in Croatia, findings from other researchers and international guidelines. Proposed instructions could be used for the development of quality national guidelines for roundabout design.

Keywords: design, roundabout, guidelines, offtracking control, design vehicle

1 Introduction

Professional rules dictate that the designers should take into account certain criteria when designing roundabouts, which include: position in traffic network (urban, rural), spatial limits, traffic flow, intersection capacity and safety. Unfortunately, Croatian designers frequently disregard some of these criteria. It is mainly due to the inexistence of official Croatian guidelines for roundabout design. The other reason is that tenders are frequently won by designers lacking sufficient experience in roundabout design. This paper points to the most frequent mistakes in roundabout design on the example of a constructed intersection.

2 Roundabouts design – Croatian practice

Roundabout design in Croatia is, due to the lack of official guidelines, usually carried out according to the guidelines of the Institute of Transport and Communications [1], then according to German guidelines [2], Austrian guidelines [3] and Swiss norms [4]. When analyzing the mentioned documents it can be concluded that they give similar approach in designing roundabouts which comes down to five steps:

- 1 designing the intersection elements (islands, lane curbs on entrance and exit, ...) and assembling them into an intersection project;
- 2 offtracking control of the designed intersection;
- 3 correction of design elements (in case previously designed intersection does not meet offtracking control requirements);
- 4 sight distance check;
- 5 fastest path check.

This approach represents the biggest defect of the mentioned guidelines and norms because it is based on a highly iterative procedure which can significantly prolong the designing procedure. What worries is the fact that in the national designing practice intersection design is usually reduced to shaping individual elements. Offtracking control and the correction of design elements is frequently disregarded in spite of many software products on the market which [5, 6] allow very simple offtracking control.

2.1 An example of a poorly designed roundabout

The previous chapter outlined the main reasons for inadequately designed roundabouts in Croatia. The roundabout in the town of Vrbovec constructed in 2013 is an example of this. The construction of this roundabout was an attempt to improve the channelization of traffic flows at the intersection of four streets (Zagrebačka (D41), Bjelovarska (D28), Križevačka (D41), M. Gupca Street) and the entrance to the petrol station (Figure 1). Because of five intersection legs and spatial restrictions the designers had an exceptionally demanding task in front of them. Axes of the existing roads were reconstructed to intersect in the middle of the elevated circular island with the 11.5 m radii. The reconstructed axes intersect at the angles from 37 to 150°. The roundabout has 1.0 m wide truck apron and the 5.5 m wide circular lane. Lane width at intersection legs ranges between 3.1 to 3.9 m, depending on the rank of the road: M. Gupca Street is in the category of street roads, while other streets are categorized as state roads (D28 and D41). Elevated dividing islands are 15.0 to 19.0 m long and were constructed on four legs. In the roundabout zone pedestrian and cyclist traffic is organized with level crossings on all legs.

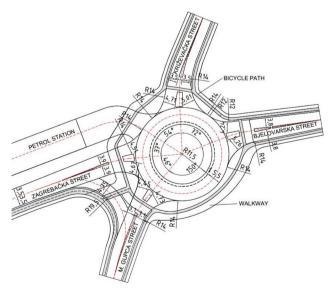
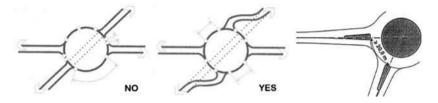


Figure 1 Plan of the roundabout in Vrbovec

After the roundabout construction and its opening to traffic it was found that, when turning from Zagrebačka and Bjelovarska into Križevačka Street, trailers and semi-trailers of heavy trucks tread with their wheels on the elevated curbs. The basic reasons for that are the following:

- \cdot exit lane width was insufficient because offtracking control with design vehicles was not taken into consideration;
- the applied rounding radii of carriageway edges, recommended by design guidelines [1] are applicable at intersections with approach road intersection axes of 90°, but not in the case of the mentioned intersection;
- recommendations of guidelines [8] and norms [3] which refer to the smallest lengths of the arc between the neighbouring legs axes were disregarded (Figure 2).





2.2 Reconstruction solution

After offtracking control, by means of a specialized software [7] for the design vehicle 16.5 m long truck with semitrailer, it was found that the mentioned lane on Križevačka street should be widened by roughly 1.3 m (Figure 3). Although additional offtracking control showed that there is a need for widening the remaining lanes (for the value ranging between 0.1 to 0.5 m) only that critical lane was reconstructed (Figures 3, 4). Additional costs and the waste of time could have been avoided if offtracking control had been conducted already in the design phase.

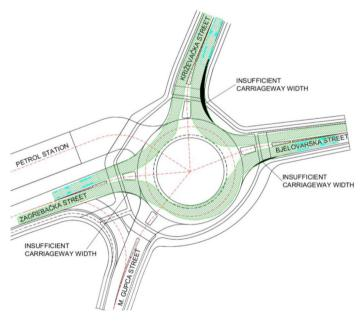


Figure 3 Offtracking control of the roundabout in Vrbovec



Figure 4 Lane widening on Križevačka Street

3 Proposal of offtracking control at roundabouts

At all intersections including roundabouts safe and unobstructed traffic flow should be secured. That is the reason why in the designing phase it is essential to check the design vehicle's possibility of passing through the roundabout.

3.1 Design vehicle selection

Just as in Croatia there are no official guidelines for roundabout design, there are, equally, no defined design vehicles for offtracking control at such intersections. The valid Croatian norm for the design and construction of intersections at grade (based on standard JUS U.C4.050 from 1990) defines the following design vehicles for offtracking testing conditions: a truck and a truck with trailer [15]. The mentioned norm does not include the rules for designing roundabouts, and the features of design vehicles defined by the norm [15] have not been harmonized with the features of the vehicles defined in the existing legislation of the Republic of Croatia [14]. Namely, the dimensions of vehicles in road traffic in the Republic of Croatia, as well as in other EU member states, have been harmonized with the Council's Directive 2002/7/EC (96/53/EC) [13] through the book of regulations [14] which prescribes the technical categories of vehicles, their dimensions and masses, axial load carrying capacity, devices and equipment that they must possess and the requirements that the devices and equipment of motor vehicles and trailers in road traffic must meet. With regard to the stated facts it can be concluded that in Croatia it is necessary to establish the range of vehicles for the selection of the design vehicle according to the position of the intersection in the road network. The range of vehicles can be established by means of three principles:

- by statistical data analysis on the presence of a certain group of vehicles (personal vehicles, freight vehicles, truck trailers, buses) and their dimensions on the roads in Croatia, in which the criterion for the design vehicle selection would be the frequency of appearance;
- 2 by statistical data analysis on the presence of a certain group of vehicles (personal vehicles, freight vehicles, truck trailers, buses) and their dimensions on the roads in Croatia, in which the criterion for the design vehicle selection would be the vehicle dimensions (the selected design vehicle should have bigger dimensions and bigger smallest turning radius than the other vehicles from its group);
- 3 by selecting a vehicle from the existing range of design vehicles of the discussed guidelines [9, 10, 11, 12] according to the criterion of the biggest width occupied by the vehicles in driving on curves. Here it should be mentioned that German [10] and Serbian [8] guidelines offer the widest range of vehicles and that, unlike other guidelines, take into account garbage trucks and public transport vehicles (articulated bus).

3.2 Offtracking control

Offtracking control should be checked at all intersection legs and for all three directions: straight, right and left (Figure 5).

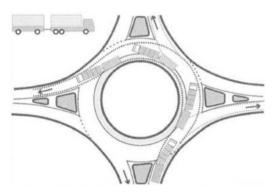


Figure 5 Offtracking control at roundabouts [8]

In order to have a drivable roundabout according to [2, 3, 4, 8] offtracking control should meet the following requirements:

- select a design vehicle which corresponds to the intersection position in the road network;
- \cdot ensure the safety lateral width of at least 0.25 m along elevated curbs in the circular lane;
- ensure the safety lateral width of at least 0.25 m along elevated curbs at entrance and exit;
- the design vehicle bus is not allowed to use the paved part of the circular pavement around the central island (truck apron);
- · offtracking control should be conducted by design vehicle's templates or verified software.

4 Conclusions

One of the main problems in designing roundabouts in Croatia is the lack of quality design guidelines and frequent dereliction of important design steps such as offtracking control, which cause significant mistakes leading to unnecessary reconstruction expenses as well as the reduced traffic flow safety at intersections. Special attention should be dedicated to offtracking control during the reconstruction of the existing intersections, where larger departures of intersection angles from the right angle lead to additional designing problems. Due to this it is important to clearly establish minimum allowable intersection angles for which the diversion of the approach road axis is not necessary. Since the selection of the design vehicle plays the most important role in appropriate roundabout design, it is indispensable to define the range of the design vehicles and harmonize their characteristics with those of vehicles defined in the existing legislature of the Republic of Croatia.

References

- Dadić, I., Tollazzi, T., Legac, I., Čičak, M., Marić, V., Kos, G., Brlek, P.: Smjernice za projektiranje i opremanje raskrižja kružnog oblika – rotora, Institut prometa i veza, Zagreb, 2002.
- [2] Merkblatt für die Anlage von Kreisverkehren, K 10000, FGSV (Forschungsgesellschaft für Strassenund Verkehrswesen), Köln, 2006.
- [3] Plangleiche Knoten Kreisverkehre, Österreichische Forschungsgesellschaft Straße-Schiene-Verkehr (FSV), (RVS 03.05.14), Wien, 2010.
- [4] SN 640 263 Schweizer Norm, Knoten mit Kreisverkehr, VSS, Zürich, 2000.
- [5] Vehicle Tracking. Integrated swept path analysis software. http://www.autodesk.com/products/ vehicle-tracking/overview
- [6] Model, Analyze, and Visualize 3D Vehicle Swept Path Movement. http://www.transoftsolutions.com/ autoturnpro
- [7] Savoy Computing Services Limited, User Manual for AutoTrack 5, Vehicle Swept Path Analysis, August 2003.
- [8] Maletin, M. et al.: Tehnička uputstva za projektovanje površinskih raskrsnica (PGS-PR/07), Građevinski centar, Beograd, 2010.
- [9] Plangleiche Knoten Kreuzungen, T-Kreuzungen, Österreichische Forschungsgesellschaft Straße-Schiene-Verkehr (FSV), (RVS 03.05.12), Wien, 2007.
- [10] Bemessungsfahrzeuge und Schleppkurven zur Überprüfung der Befahrbarkeit von Verkehrsflächen, Forschungsgessellschaft für Straßen und Verkehrswesen (FGSV), Köln, 2001.
- [11] Maletin, M. et al.: Tehnička uputstva za planiranje i projektovanje gradske putne mreže (PGS-M/06), Građevinski centar, Beograd, 2010.
- [12] SN 640 271a Schweizer Norm, Kontrolle der Befahrbarkeit, VSS, Zürich, 1990.
- [13] Directive 2002/7/EC of the European Parliament and of the Council of 18 February 2002 amending Council Directive 96/53/EC laying down for certain road vehicles circulating within the Community the maximum authorised dimensions in national and international traffic and the maximum authorised weights in international traffic, OJ L 67, 9.3.2002.
- [14] Pravilnik o tehničkim uvjetima vozila u prometu na cestama, NN 74/09, 51/10, 84/10, 145/11 i 140/13, 2013.
- [15] HRN U.C4.050, Projektiranje i građenje cesta, površinski čvorovi, tehnički uvjeti, 1990.